



RZ 3 ZONE 68 SECTION CLASSIFICATION COMPACT SIZE SINGLE DWELLING REV DRAWN CHECKED APPROVED AK AK CS

DO NOT SCALE OFF DRAWINGS. DIMENSIONS ARE IN METRES INFORMATION ON THIS PLAN IS TO BE USED AS A GUIDE ONLY INFORMATION ON THIS PLAN IS TO BE USED AS A GUIDE ONLY. FOR THE DESIGN PROCESS. APPROVED EDP PLANNING CONTROLS NEED TO BE CHECKED AGAINST PRECINCT CODE UPLIFTS. PLANS TO BE READ IN CONJUNCTION WITH THE TERRITORY PLAN ALONG WITH BLOCK DISCLOSURE PLANS AND THE GINNINDERRY DESIGN REQUIREMENTS TO CONFIRM ALL CURRENT CONTROLS PERTAINING TO YOUR BLOCK.

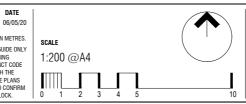
Lower Floor Level

Upper Floor Level

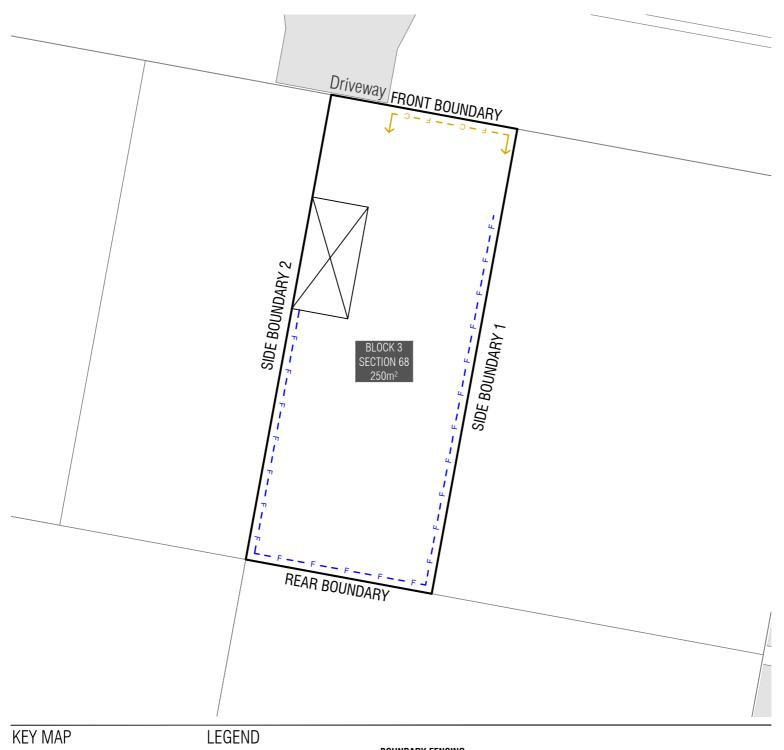
DATE

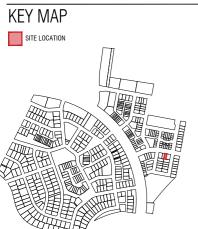
unscreened element Upper floor level (side setbacks) - external wall (screened)

Articulation Elements (Articulation Zone) refer to Planning Controls Plan











Block Boundary



Garage Location

PRIVATE OPEN SPACE (POS) refer to SDHDC:

R40 for compact blocks

PRINCIPLE PRIVATE OPEN SPACE (PPOS)

refer to SDHDC R41 and Table 8

Services

Refer to Block Disclosure Plan for location of service access to this block. Proposed Fencing and Courtyard Walls to integrate service ties and meters.

DATE

BOUNDARY FENCING

Side, Rear and Rear Lane Boundaries

Maximum height 1.8m | Minimum setback 0m (100%) | Not forward of building line refer to EPSDD: Fences and Freestanding Walls Factsheet 2014

Construction and Finish

Inter-allotment fencing to be max 1.8m high timber paling fencing or lapped and capped timber paling fencing.

If Colorbond is used, the profile must be Neetascreen or a mini orb profile colour "Basalt". refer to Ginninderry Design Requirements

Mandatory Village/Green Link, Courtyard Walls and Fencing Maximum height: PPOS screen 1.5m | otherwise 1.2m Minimum setback: 100% @ 0m

refer to Fencing Controls Plan



Return Boundary Fencing to Building Line or Side Fence

BLOCK INFORMATION

RZ3 ZONE 68 SECTION CLASSIFICATION COMPACT SIZE SINGLE DWELLING REV DRAWN CHECKED APPROVED AK AK CS

DO NOT SCALE OFF DRAWINGS. DIMENSIONS ARE IN METRES INFORMATION ON THIS PLAN IS TO BE USED AS A GUIDE ONLY INFORMATION ON THIS PLAN IS TO BE USED AS A GUIDE ONLY. FOR THE DESIGN PROCESS. APPROVED EDP PLANNING CONTROLS NEED TO BE CHECKED AGAINST PRECINCT CODE UPLIFTS. PLANS TO BE READ IN CONJUNCTION WITH THE TERRITORY PLAN ALONG WITH BLOCK DISCLOSURE PLANS AND THE GINNINDERRY DESIGN REQUIREMENTS TO CONFIRM ALL CURRENT CONTROLS PERTAINING TO YOUR BLOCK.

